




## **NWS Hazard Simplification Project**

#### WMO CAP Meeting, Geneva





Eli Jacks, Chief, Forecast Services Division Danielle Nagele, Haz Simp Project Manager NOAA/National Weather Service

Dec. 4, 2018

## The NWS Watch, Warning, Advisory (WWA) System Headline Term Definitions

## Watch

# Warning

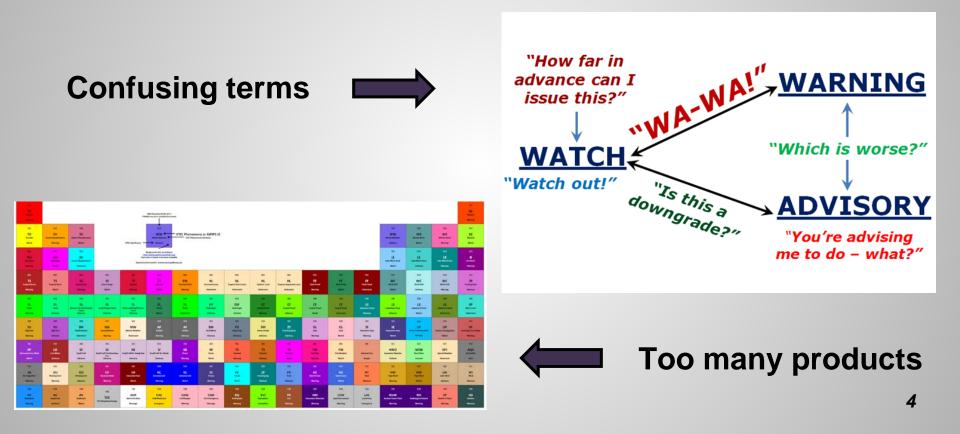
Advisory

We **FORECAST THE POTENTIAL** for a significant hazard. Timing and/or occurrence is still uncertain.

We **WARN FOR A DANGEROUS** hazard that is imminent or occurring. Significant threat to life and/or property.

We **ADVISE CAUTION** for less serious hazards that are also imminent or occurring - but could pose a threat to life and/or property if caution is not exercised.

## The NWS Watch, Warning and Advisory System: <u>Issues Related to Confusion</u>



## The NWS WWA System: Service Assessment Feedback on Message Complexity

## Hurricane/Post Tropical Cyclone Sandy: "...NWS products for coastal storms are confusing..."

**19 products to describe 2 hazards:** 

Wind and Flood





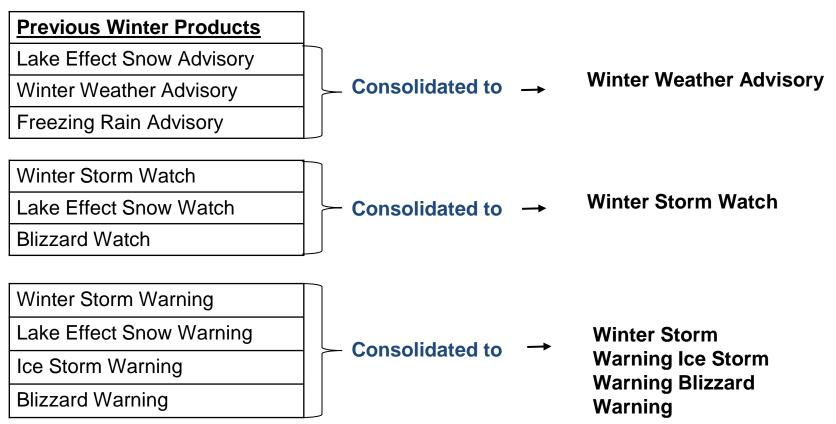
## Examples of How We "Retrofitted" CAP to Our Existing Products

Alert Name	CAP	CAP	CAP	Response	Event
	Urgency	Severity	Certainty	Туре	Code

Extreme Wind Warning	Immediate	Extreme	Observed	Shelter	EWW
Flood Watch	Future	Severe	Possible	Prepare	FFA
Flash Flood Watch	Future	Severe	Possible	Monitor	FFA
Flood Watch	Future	Severe	Possible	Prepare	FLA
Flash Flood Warning	Immediate	Severe	Likely	Avoid	FFS
Flash Flood Warning	Immediate	Severe	Likely	Avoid	FFW
Flood Warning	Immediate	Severe	Likely	Avoid	FLS
Flood Advisory	Expected	Minor	Likely	Avoid	NWS

## **Repair: Initial Winter Consolidation**

#### Completed: Oct. 2, 2017



## Generalizable Public Surveys Public Understanding and Response

What: Series of surveys using a representative sample of the general public.

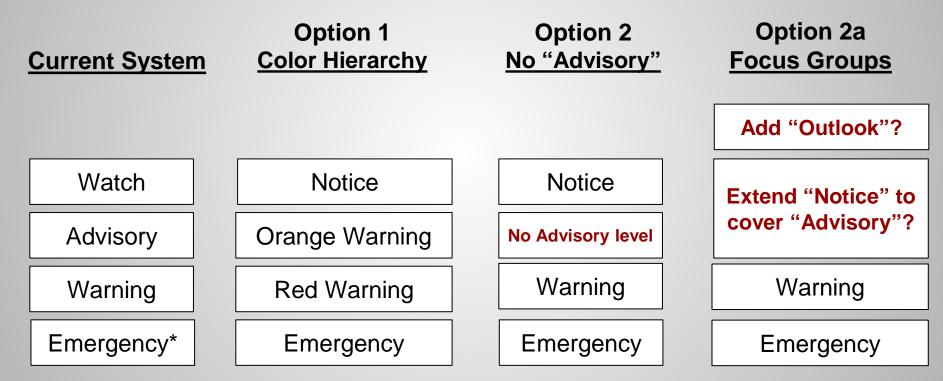
Why: Address two major questions...

- 1. Does the public understand current headlines (Watch, Warning, Advisory)?
- 2. How does the public respond to alternative headlines?

#### **Question 1 Results:**

	Response Options				
Term Used in Question	A storm is possible, and may pose a threat to life and/or property	A storm is certain, and may pose a threat to life and/or property	A storm is certain, but does not pose a direct threat to life and/or property		
Winter Storm Warning	43.9%	43.1%	13.0%		
Winter Weather Advisory	60.6%	24.9%	14.5%		
Winter Storm Watch	70.6%	18.6%	10.8%		

### **Possible End-State Options** Based on Previous Engagement and Survey Results



\*Tornado and Flash Flood only

### **Reformatting Examples**

#### Impact-Based Warnings (IBW)

HAZARD...Heavy rain producing flash flooding.

**<u>SOURCE</u>**...County officials and radar estimates.

**IMPACT**...The Howard 911 Center reported flooding on Main Street in Ellicott City. Please seek higher ground immediately.

LAT...LON 4259 9585 4291 9565 4291 9550 4283 9538 4269 9539 4256 9569 4256 9577 TIME...MOT...LOC 0023Z 225DEG 27KT 4260 9567

TORNADO...OBSERVED TORNADO DAMAGE THREAT...CATASTROPHIC HAIL...1.SOIN

#### "What, Where, When, Impacts" (3W)

WHAT...Blizzard conditions. Winds gusting to 50 to 60 mph will cause whiteout conditions in blowing snow.

WHERE...Plymouth County

WHEN... Until 8 PM EDT this evening.

<u>IMPACTS</u>...Travel will be very dangerous. Wet snow and strong winds will result in power outages and tree damage.

\$\$

## Applying CAP to a New System (?)

Extreme - Emergency Level	N/A	N/A	High Wind Emergency
Severe - Warning Level	High Wind Notice (Outlook)	High Wind Notice (Watch)	Red Warning for High Wind
Moderate - Advisory Level	High Wind Notice (Outlook)	High Wind Notice (Watch)	Orange Warning for Gusty Winds
Minor - Not "Flagship"	No Headline	In Forecast Only: Windy conditions likely tonight	In Forecast Only: Windy conditions today
	Possible - Outlook Level	Likely - Watch level	Observed (Occurring/Imminent) - Warning Level





## Thank you!

Elliott.Jacks@noaa.gov

https://www.weather.gov/hazardsimplification/

